Form No. 10-306 (Rev. 10-74)

UNITED STATES DEPARTMENT OF THE INTERIOR NATIONAL PARK SERVICE

TIONAL REGISTER OF HISTORIC PLACES INVENTORY -- NOMINATION FORM

PH	00	69	3 3	570	1
FOR NPS					
RECEIVED	, DEI	3121	1/8		
DATE EN 1	ERED		JAN 2	5 1979	

Washington 98002

FOR FEDERAL PROPERTIES

SEE INSTRUCTIONS IN HOW TO COMPLETE NATIONAL REGISTER FORMS TYPE ALL ENTRIES -- COMPLETE APPLICABLE SECTIONS

1 NAME

HISTORIC

United States Post Office and Federal Building, LaGrande, Oregon

AND/OR COMMON

Federal Building, LaGrande, Oregon

2 LOCATION

STREET & NUMBER

1010 Adams Street	· · ·	NOT FOR PUBLICATI	ON	
CITY, TOWN		CONGRESSIONAL D	ISTRICT	
LaGrande	VICINITY OF	02		
STATE	CODE	COUNTY	CODE	
Oregon	41	Union	061	

2 CLASSIFICATION

CATEGORY	OWNERSHIP	STATUS	PRESI	ENTUSE
DISTRICT		X_OCCUPIED	AGRICULTURE	MUSEUM
X_BUILDING(S)	PRIVATE		COMMERCIAL	PARK
	ВОТН	WORK IN PROGRESS	EDUCATIONAL	PRIVATE RESIDENCE
SITE	PUBLIC ACQUISITION	ACCESSIBLE	ENTERTAINMENT	RELIGIOUS
OBJECT	IN PROCESS	X_YES: RESTRICTED	XGOVERNMENT	SCIENTIFIC
	BEING CONSIDERED	YES: UNRESTRICTED	_INDUSTRIAL	TRANSPORTATION
		NO	MILITARY	OTHER

4 AGENCY

STREET & NUMBER

General Services Administration, Region 10

REGIONAL HEADQUARTERS: (If applicable)

Auburn

Regional Headquarters Building

STREET & NOMBER			
	GSA Center, 10PG		
CITY, TOWN		STATE	······································
	Auburn VICINITY OF	- Washington	98002
5 LOCATION OF	LEGAL DESCRIPTION	1	
COURTHOUSE, REGISTRY OF DEEDS, ETC.	Union County Courthouse		
STREET & NUMBER	1100 L Avenue		
CITY, TOWN		STATE	
	LaGrande	Oregon	
6 REPRESENTAT	TION IN EXISTING SU	RVEYS	
TITLE			
	Inventory of Historic P	laces, General Services Ad	Iministration
DATE			
	July 31, 1972	X FEDERALSTATECOUNTYLOCA	NL
DEPOSITORY FOR SURVEY RECORDS	GSA Center, Regional He	adquarters Building	
CITY TOWN		STATE	

7 DESCRIPTION

CONDITION

EXCELLENT	DETERIORATED	UNALTERED	X ORIGINAL SI	ITE
X.GOOD	RUINS	XALTERED	MOVED	DATE
FAIR	UNEXPOSED		-	

CHECK ONE

CHECK ONE

DESCRIBE THE PRESENT AND ORIGINAL (IF KNOWN) PHYSICAL APPEARANCE The Federal Building marks the Northwestern end of LaGrande's central retail core. It fronts onto Adams Avenue, LaGrande's "Main Street." Deciduous trees shield the building's north (Adams Avenue) and west (4th Street) facades and the small grassy areas at the two main building entrances. Plantings of lilacs, rhododendrons, dwarf cyprus, barberry, and bridal wreath dating from 1967, surround the base of the building and the entrance pathways. The rest of the site is occupied by 18 parking spaces and a driveway. (The original macadam drive was replaced by concrete and extended in 1931.) An August 1909 site plan shows assorted firs, box elders, locusts, maples, pear and cherry trees and a rose garden. The foundations of the "Berry Building" were in the southeast corner of the site. The small brick building was moved to a new location at the time of the government purchase. A public drinking fountain was in use at the corner of 4th and Adams until at least 1927. The lot next door, across an alley, was vacant until 1923 when the Arcade theater was built.


The Federal Building is only 80' wide and 47' deep. It is a detached, rectangular building consisting of two storeys and a basement. Its style is Georgian Revival. The building is of brick wall-bearing construction with wood beams and joist floors, steel trussed second floor ceiling, and steel trussed and wood joist roof. The foundation is a spreadfooting.

Dark red brick laid in Flemish Bond faces the building and forms "quoins" at each corner. String course, window sills, lintels and keystones are of stone, as are the cheek blocks of the stairways at the two main entrances on the Adams Avenue and 4th Street facades. The granite steps were replaced by concrete in 1931. The low hipped, metal roof with small, rounded dormers is mostly hidden from street level view by a wood and sheet metal parapet and balustrade over a wood cornice. A single brick chimney stack may be seen near the east end of the roof. All of the wood trim is painted white.

The main facade is horizontally divided into a granite base, brick first and second storeys separated by a stone string course, and a wood entablature. Five bays form the vertical division. The portion of the facade containing the three central bays is recessed about six inches. Simulated quoins, like those on the building corners, embellish the intersection of the recessed central portion with the two end bays.

The end bays are identical. A small grilled opening in the base admits light to the basement. Directly above, in the first storey, is a vertical 4' X 8' double-hung window. It has wood mullions dividing its 16 lights and a wood sash. The sill is stone as is the keystone in the flat arch above the window. Over the flat arch is a stucco semi-circular blind arch. A brick frame, 12" wide and recessed slightly from the

NATIONAL REGISTER OF HISTORIC PLACES INVENTORY -- NOMINATION FORM



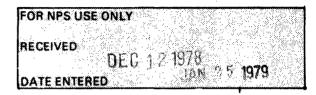
1

CONTINUATION SHEET

ITEM NUMBER 6 PAGE

Survey of Federal Government Property in Oregon 1968 <u>X</u> State Department of Transportation State Historic Preservation Office 525 Trade Street, S.E. Salem, Oregon 97310

NATIONAL REGISTER OF HISTORIC PLACES INVENTORY -- NOMINATION FORM



CONTINUATION SHEET

ITEM NUMBER 7 PAGE 2

plane of the wall surface surrounds the window and its arch. The frame has a stone keystone and imposts. In the second storey is a 4' X 6' window similar to the one below, with only a protruding brick panel below its sill and a shaped stone lintel. Three pairs of similar windows, with 12 lights are distributed symmetrically across the second storey of the central bays.


In each of the bays framing the central opening in the first storey is a window of the same general size and shape as those of the end bays, but the brick frame and blind arch are replaced by a Palladianesque fanlight and sidelights. The sill and a panel beneath it is of wood. The original clear glass in the fanlights was replaced by obscure glass in 1964.

Wood pilasters modeled after columns of the Roman Doric order and a heavy entablature frame the centrally located entrance. Over the entablature is a fanlight like that of the windows. The original wood door was replaced in 1964 by a door of aluminum and glass. The original black wrought iron hand rails capped with brass remain on the landing. Six other sets of hand rails were added between 1951 and 1964 on the 12 riser stairway. Two original metal lamps capped by white glass globes remain mounted on the wall on either side of the entrance. Eight inch high cast aluminum letters reading "Federal Office Building" were added in 1964 along with two circular United States seals over the entrance. The original sign reading "United States Post Office, LaGrande, Oregon" was removed as was the 21' flagpole that had risen from the roof in front of the central dormer.

The details of the 4th Street facade are almost identical to those of the Adams Avenue facade except in arrangement and number. Symmetrically distributed across three bays are an entrance (with pilasters, entablature, fanlight, aluminum door and wall lamps) on the left, and two large, arched windows with a tiny, two light window between the second storey of the main facade flanking a set of two twelve light windows. The nine riser stairway has the original wrought iron handrails on the landing. One basement window with a wrought iron grille opens in the stone base.

The east facade is simpler. Three bays of second storey sixteen light rectangular windows are above windows similar to those of the main facade's first storey end bays.

NATIONAL REGISTER OF HISTORIC PLACES INVENTORY -- NOMINATION FORM



CONTINUATION SHEET

ITEM NUMBER 7 PAGE 3


While the three other facades have not been substantially altered since construction, the rear facade has seen considerable change. In 1931 an 8' X 11' mailing vestibule was enlarged to four times its original size. Later, three large and two smaller windows in the main building behind and to the left of the vestibule were removed and replaced by two smaller windows. A metal fire escape was added in 1964 and new access stairs to the basement were installed. In the two end bays of the rear facade are arched windows like those in the central bays of the main facade. Above them in the second storey are two sixteen light windows similar to those described previously. One small four light window and three sets of two twelve light windows are distributed across the central bays of the second storey. One set of two twelve light windows is on the left of the mailing vestibule on the ground floor. The vestibule itself is of brick. It is a single storey with a flat roof, small rectangular windows and a door on either end, and a windowless south facade.

Much of the 6,020 square feet of usable space in the LaGrande Federal Building was originally graced with "Average Green" and Alaska marble stairs and wainscoting, wood, moulded plaster and bronze detailing, terrazzo floors and gold lettering on postal service windows. The 2,256 square foot Post Office lobby just inside the two main entrances was especially rich in ornament.

The first interior alterations came in 1930 when the Adams Avenue entrance vestibule was enlarged by about 2 feet in both horizontal dimensions. The new vestibule, designed in the office of the Treasury Department Supervising Architect, J. A. Wetmore, was specified to match the existing one. The 1931 enlargement of the mailing vestibule affected mostly the workroom in the rear of the building. Again, the details were to match those existing.

Little further change was seen until the Post Office moved to a new location in 1963. Wesley A. Korman, a Pendleton, Oregon, architect, was hired for the "modernization and conversion" of the building and its site. Some marble and fixtures were removed from the restrooms. Both entrance vestibules, all marble base and oak wainscoting, directory

NATIONAL REGISTER OF HISTORIC PLACES INVENTORY -- NOMINATION FORM



CONTINUATION SHEET

ITEM NUMBER 7 PAGE 4

boards, bulletin boards, counters, built-in desks, hanging glass lighting fixtures and the screen of arched bays containing lock boxes and service windows were removed from the first storey. All wood and terrazzo floors were covered with grey-green vinyl asbestos tile with a black rubber base. Gypboard ceilings were installed at 15'2" in the lobby and 8' in the corridor. Suspended ceilings of 12" X 12" acoustical tile were installed in the other usable spaces. Ranks of fluorescent lighting fixtures were installed throughout. The existing marble treads on the stairway from the lobby to the second storey were removed, inverted, ground, polished and reset on their risers. A new 3/4" rift oak plywood wainscot was added in the staircase.

The first storey that had been occupied by the Post Office was divided into five smaller offices for Selective Service System, U.S. Geological Survey, U.S. Forest Service, Agricultural Stabilization and Conservation Service, and Navy Recruiting. The basic arrangement of the second storey remained the same with seven offices for the Civil Service Commission, Internal Revenue Service, Soil Conservation Service, and Agricultural Extension Service. Original doors, transoms, and wood trim were left intact there, although fire doors were installed.

In 1967 air conditioning was installed, but no further major alterations have occurred. A proposed 1975 renovation was abandoned when the Selective Service System abolished its LaGrande office. The building is now occupied mostly by agricultural agencies.

8 SIGNIFICANCE

PERIOD	ΔΕ	EAS OF SIGNIFICANCE CH	ECK AND JUSTIEV BELOW	
	ARCHEOLOGY-PREHISTORIC ARCHEOLOGY-HISTORIC AGRICULTURE	COMMUNITY PLANNING CONSERVATION ECONOMICS	LANDSCAPE ARCHITECTURE LAW LITERATURE	RELIGION SCIENCE SCULPTURE
1600-1699 1700-1799	ARCHITECTURE	EDUCATION ENGINEERING	MILITARY MUSIC	SOCIAL/HUMANITARIAN THEATER
1800-1899 X1900-	COMMERCE COMMUNICATIONS	EXPLORATION/SETTLEMENT INDUSTRY INVENTION	PHILOSOPHY POLITICS/GOVERNMENT	TRANSPORTATION OTHER (SPECIFY)
· Miles and the second second second				

SPECIFIC DATES	Designed	1911	BUILDER/ARCHITECT Treasury Department, Supervising
SECOND DAILS	Built	1913	Architect, James Knox Taylor
ومواكا ومعادية ويحاف والمتعاولين والمتعادية والمتعادية والمتعادة			

STATEMENT OF SIGNIFICANCE

LaGrande is a town of about 10,500 people in Eastern Oregon's beautiful Grande Ronde Valley, a prosperous farming and lumbering area. The site was first settled by Mr. and Mrs. Ben Brown in 1861 and narrowly escaped being named "Brownsville" when a town of that name was noted in a neighboring county. A Frenchman named Henri Dause was responsible for the name "LaGrande."

In 1862 a hotel and livery stable opened. Union County was created in 1864, during crucial days of the Civil War. After a brief but dramatic tussle with the nearby settlement of Union, LaGrande became the county seat. In 1876 Blue Mountain University was founded in LaGrande, but failed financially eight years later. The Indian wars of 1876 brushed the town, but no actual battles occurred there. The first mail delivery was via emigrant wagon, then by Pony Express and later by stagecoach. The railroad came through in 1883 and LaGrande's future was securely established.

In 1909 the Federal Government purchased a site on Adams Avenue for the construction of a Post Office and Federal Building. The <u>LaGrande Evening</u> <u>Observer</u> reported the sale of the property by Jonas M. Berry and his wife, S. Spratte Berry on May 4, 1909:

"An <u>Oregonian</u> dispatch says the Treasury Department at Washington has mailed the J. M. Berry check of \$8,750.00 to District Attorney McCourt at Portland to be transferred to Mr. Berry here. It will probably be several days yet before the payment reaches LaGrande.

Mr. and Mrs. Berry are disposing of their household goods rapidly and immediately on receipt of their check will take the train for Portland, their future home."

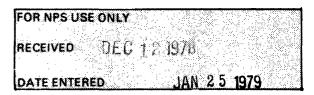
The building drawings entitled "U.S. Post Office, LaGrande, Oregon" date from 1911. A similar building had been constructed as a Post Office in New London, Connecticut. The Supervising Architect for the Treasury

9 MAJOR BIBLIOGRAPHICAL REFERENCES

See continuation sheet number 8.

10 GEOGRAPHICAL D	АТА	less schon on	ξ
ACREAGE OF NOMINATED PROPERTY		-	
UTM REFERENCES			
A 1, 1 4 1, 4 2, 6, ZONE EASTING C 1 1 1 L VERBAL BOUNDARY DESCRIP Lots 1, 2, 3, 4 and 5		BLEAST ZONE EAST DLL	
Union County, Orego		• · · ·	
LIST ALL STATES AND C	OUNTIES FOR PROPERT	TES OVERLAPPING ST	ATE OR COUNTY BOUNDARIES
STATE	CODE	COUNTY	CODE
NONE			
STATE	CODE	COUNTY	CODE
General Services Ad			TELEPHONE
Regional Headquarte	ers Building, GSA	Center, 10PG	(206) 833-6500 STATE
Auburn			Washington 98002
	PF NOMINATIO	ON OFFICER RECOMM	ud & ralbal
STATE	HISTORIC PRESERVATI YES_XNO	ON OFFICER RECOMM	ENDATION E HISTORIC PRESERVATION OFFICER SIGNATURE lational Register, certifying that the State
STATE In compliance with Executive Order Historic Preservation Officer has be	HISTORIC PRESERVATI YES_XNO r 11593, I hereby nomina sen allowed 90 days in w	ION OFFICER RECOMM	E HISTORIC PRESERVATION OFFICER SIGNATURE lational Register, certifying that the State ination to the State Review Board and to
STATE In compliance with Executive Order Historic Preservation Officer has be evaluate its significance. The evalua	HISTORIC PRESERVATI YES_XNO r 11593, I hereby nomina een allowed 90 days in w ated level of significance, i	ION OFFICER RECOMM	E HISTORIC PRESERVATION OFFICER SIGNATURE lational Register, certifying that the State ination to the State Review Board and to te Local.
STATE In compliance with Executive Order Historic Preservation Officer has be evaluate its significance. The evalua FEDERAL REPRESENTATIVE SIGN TITLE	HISTORIC PRESERVATI YES_XNO r 11593, I hereby nomina een allowed 90 days in w ated level of significance i NATURE	ION OFFICER RECOMM	E HISTORIC PRESERVATION OFFICER SIGNATURE lational Register, certifying that the State ination to the State Review Board and to
STATE In compliance with Executive Order Historic Preservation Officer has be evaluate its significance. The evalua FEDERAL REPRESENTATIVE SIGN	HISTORIC PRESERVATI YES_XNO r 11593, I hereby nomina een allowed 90 days in w ated level of significance i NATURE VATURE vation_Officer, O	ION OFFICER RECOMM	E HISTORIC PRESERVATION OFFICER SIGNATURE lational Register, certifying that the State ination to the State Review Board and to te Local. 12.6.78 DATE
STATE In compliance with Executive Order Historic Preservation Officer has be evaluate its significance. The evalua FEDERAL REPRESENTATIVE SIGN TITLE Historic Preserv FOR NPS USE ONLY	HISTORIC PRESERVATI YES_XNO r 11593, I hereby nomina sen allowed 90 days in w ated level of significance in NATURE	ION OFFICER RECOMM	E HISTORIC PRESERVATION OFFICER SIGNATURE lational Register, certifying that the State ination to the State Review Board and to te Local. 12.6.78 DATE
STATE In compliance with Executive Order Historic Preservation Officer has be evaluate its significance. The evalua FEDERAL REPRESENTATIVE SIGN TITLE Historic Preserv FOR NPS USE ONLY I HEREBY CERTIFY THAT THIS P ONDECTOR OF THE OF THE OF	HISTORIC PRESERVATI YES_XNO r 11593, I hereby nomina een allowed 90 days in w ated level of significance in NATURENO VATURENO PROPERTY IS INCLUDED	ION OFFICER RECOMM	E HISTORIC PRESERVATION OFFICER SIGNATURE lational Register, certifying that the State ination to the State Review Board and to te Local. 12.6.78 DATE DATE DATE DATE DATE DATE DATE THE NATIONAL REGISTOR
STATE In compliance with Executive Order Historic Preservation Officer has be evaluate its significance. The evalua FEDERAL REPRESENTATIVE SIGN TITLE Historic Preserv FOR NPS USE ONLY I HEREBY CERTIFY THAT THIS P Maubule	HISTORIC PRESERVATI YES_XNO r 11593, I hereby nomina een allowed 90 days in w ated level of significance i NATURE Yation_Officer, C ROPERTY IS INCLUDED	ION OFFICER RECOMM	E HISTORIC PRESERVATION OFFICER SIGNATURE lational Register, certifying that the State ination to the State Review Board and to te Local. 12.6.78 DATE

NATIONAL REGISTER OF HISTORIC PLACES INVENTORY -- NOMINATION FORM



5

CONTINUATION SHEET

ITEM NUMBER 8 PAGE

Department at that time was James Knox Taylor who had worked for Cass Gilbert in New York before joining the Supervising Architect's office in 1897. The drawings were also signed by a J. S. Willis, but exactly who was the designer of the building is not known.

The total amount allocated by Congress for the site acquisition and construction in LaGrande was \$65,000. Work on the building seems to have progressed steadily. The <u>Evening Observer</u> of February 11, 1913, was able to make the following report:

"Albeit probably along makeshift propositions, the LaGrande Post Office continues to plan on moving February 22 into its new commodius quarters in the Federal Building. The arrival of the permanent furniture is the only stickler, but Postmaster Richey is contemplating moving in on that day even though under the most crude conditions. . .Furniture for the new home is slow in arriving, but other details, such as the constructors have in tow, will be sufficiently advanced on that date to permit occupancy."

On February 21, 1913 the Evening Observer continued the story:

"After twenty two years, the LaGrande Post Office is 'on the move' and tomorrow, though somewhat crudely at first, it is true, LaGrande patrons on Uncle Sam's letter delivery service will be served from the new building. . . The Post Office has been so long established in the I.O.O.F. building that it has long since become a landmark. . . Due to the unavoidable condition of the non-arrival of the furniture, the building cannot be thrown open to inspection now. . .when the staircase to the upper floor is ready and the land office and full inspector office furniture arrives, Postmaster Richey contemplates a sort of housewarming. . . Prior to 1891 the Post Office was located in the building now occupied by Mox Bloch on Adams Avenue. In 1891 it was moved to its present site, but shortly afterwards during the H. L. Lincoln postmastership was moved to the Sommer building for a few months only to go back to its present location and there remain until tonight. . ."

NATIONAL REGISTER OF HISTORIC PLACES INVENTORY -- NOMINATION FORM

FOR NPS USE ONLY RECEIVED DEC 12 1978 DATE ENTERED JAN 2 5 1979

CONTINUATION SHEET

ITEM NUMBER 8 PAGE 6

Today LaGrande is characterized by peaceful, tree-lined streets of older, single-family dwellings. The Italianate buildings of Eastern Oregon State College (established in 1929) occupy a hillside site. The campus, with 1,500 students, is just a few blocks from the main shopping area and is equally near the forested hills that surround the valley. In contrast to many small American towns, LaGrande has not lost its active central retail core to outlying shopping districts. It retains a commercial "main street" in six blocks of Adams Avenue. This commercial area is bounded on the northwest by the Federal Building and its neighbor across the street, the Foley Building. In contrast to most of the other buildings on downtown Adams Avenue, the Federal Building is free-standing and surrounded by lawn and trees.

David W. Powers, III, Preservation Architect for the Oregon State Historic Preservation Office, commented on the LaGrande Federal Building in a letter to the Acting Chief of the Operational Planning Staff of GSA on February 23, 1977. He wrote:


"The building is a handsomely proportioned and beautifully detailed example of the Georgian ('Colonial') Revival style of architecture which was popular in the United States from the 1890's through the early 1920's. . .The LaGrande building is a rather 'pure' example of the style in which stylistic elements (rectangular plan, strictly symmetrical elevations, hipped roof with balustrade, classicallyinspired proportions and details) are handled with an exceptionally high degree of architectural quality.

The building is one of a limited number of quality nonresidential examples of the style in Oregon. The only other generally recognized example is A. E. Doyle's Central Library in Portland, also built in 1913. . .The Building, because of its siting and function, has long been a public landmark in LaGrande. Further, it is associated with the period of largest growth and expansion of that city."

The Federal Building is almost alone as a monumental, architect-designed building in LaGrande. Only a few buildings on the college campus and one or two churches in town could be included in that category. It is certainly the only public building in LaGrande of a Georgian Colonial CONTINUATION SHEET

UNITED STATES DEPARTMENT OF THE INTERIOR NATIONAL PARK SERVICE

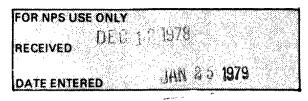
NATIONAL REGISTER OF HISTORIC PLACES INVENTORY -- NOMINATION FORM



ITEM NUMBER 8 PAGE 7

style retaining most of its original exterior appearance. The County Courthouse might have qualified, but has been almost obliterated by recent additions. The LaGrande Federal Building is clearly a unique community landmark.

NATIONAL REGISTER OF HISTORIC PLACES INVENTORY -- NOMINATION FORM



8

CONTINUATION SHEET

ITEM NUMBER 9 PAGE

ARTICLES AND ABSTRACTS:

"Early History of LaGrande Told to Neighborhood Club Ladies by Mrs. George H. Curry," circa 1920, A Record of the Historic Society of Union County, Oregon, LaGrande: 1960.

LaGrande Evening Observer, May 4, 1909; February 11, 1913; February 21, 1913.

BOOKS:

Withey, Henry F., and Elsie Rathburn Withey, <u>Biographical</u> <u>Dictionary of American Architects, Deceased</u>, New Age Publishing Company, Los Angeles: 1956.

MISCELLANEOUS INFORMATION SOURCES, GSA FILES, REGION 10:

"Community Plan for Housing Federal Agencies," Public Buildings Service, GSA, Region 10, July 7, 1961.

Construction Drawings from the Office of the Supervising Architect, Treasury Department.

"Federal Space Situation Report," Operational Planning Staff, Public Buildings Service, GSA, Region 10, September 27, 1976.

"Inventory of Historic Places," GSA, Region 10, July 31, 1972.

"LaGrande, Oregon, Federal Office Building--Progress and Final Photos," GSA, Region 10, inspection photos.

Site Acquisition documents.

"Survey of Federal Government Property in Oregon," Department of Transportation, State Historic Preservation Office, Salem: 1968.



FEDERAL BUTEDING LA GRANDE, OREGON VIEW SE ON ADAMS AVE. FROM FEDERAL BUILDING,R. KRISTINE BAK, OPERATIONAL PLANNING STAFF, 7/78 GSA REGIONAL HEADQUARTERS, REGOON 10 PHOTOGRAPH # 1 OF 7 DEC 1 2 1978 JAN 25 1979





U.S. POST DFT CET UNCON COUNTY FEDERAL BUILDING LA GRANDE, OREGON 25 1979 MAIN (ADAMS AVE.) FACADE LOOKING SOUTH KRISTINE BAK, OPERATIONAL PLANNING STAFF 7/78 GSA REGIONAL HEADQUARTERS, REGION 10 PHOTOGRAPH # 2 OF 7 DEC 1 2 1978



FEDERAL BUILDING CETLA GRANDE, OREGON WATY LOOKING WEST FROM ADAMS AVE. & DEPOT STREET KRISTINE BAK, OPERATIONAL PLANNING STAFF 7/78 GSA REGIONAL HEADQUARTERS, REGION 10AN 25 1979 PHOTOGRAPH #_____ OF ____7 DEC 1 2 1978



US, POST OFFICET UNPON COUNTY FEDERAL BUILDING, LA GRANDE, OREGON JAN 25 1979 REAR FACADE LOOKING NORTH KRISTINE BAK, OPERATIONAL PLANNING STAFF, 7/78 **GSA REGIONAL HEADQUARTERS**, REGION 10 PHOTOGRAPH # 4 OF 7 DEC 1 2 1978



U.S. POST OFFICET UNCOUNTY FEDERAL BUILDING LA GRANDE, OREGON LOOKING EAST FROM 4th AND ADAMS AVENUE KRISTINE BAK, OPERATIONAL PLANNING STAFF 7/78 GSA REGIONAL HEADQUARTERS, REGION 10



U.S. POST DEFICE + UNPON COUNTY DETAILS OF MAIN FACADE LOOKING SOUTH 2 5 1979 KRISTINE BAK, OPERATIONAL PLANNING STAFF 7/78 GSA REGIONAL HEADQUARTERS, REGION 10 PHOTOGRAPH # 6 DEC 1 2 1978 OF



US POST DEFOCEN UN, ONCON 25 1979 INTER IOR STAIRCASE UP FROM FIRST STOREY KRISTINE BAK, OPERATIONAL PLANNING STAFF 7/78 GSA REGIONAL HEADQUARTERS, REGION 10 PHOTOGRAPH # 7 OF 7 DEC 1 2 1978